

Nile Basin Initiative



INTERESTA du Bessin du Pill

Nile Basin Initiative Trust Fund / IDA

Nile Technical Regional Office (ENTRO)

Aswân

Jeddah

Eastern Nile Watershed Management Project

Cooperative Regional Assessment (CRA)

for Watershed Management

TRANSBOUNDARY ANALYSIS
ATLAS OF MAPS
EGYPT





July, 2007

The Consortium:







In association with





COMATEX NILOTICA

Addis Ababa, Ethiopia

Cairo, Egypt

Khartoum, Soudan

ATLAS OF MAPS EGYPT

DISCLAIMER

The maps in this Report are provided for the convenience of the reader. The designations employed and the presentation of the material in these maps do not imply the expression of any opinion whatsoever on the part of the Eastern Nile Technical Office (ENTRO) concerning the legal or constitutional status of any Administrative Region, State or Governorate, Country, Territory or Sea Area, or concerning the delimitation of any frontier.

LIST OF MAPS

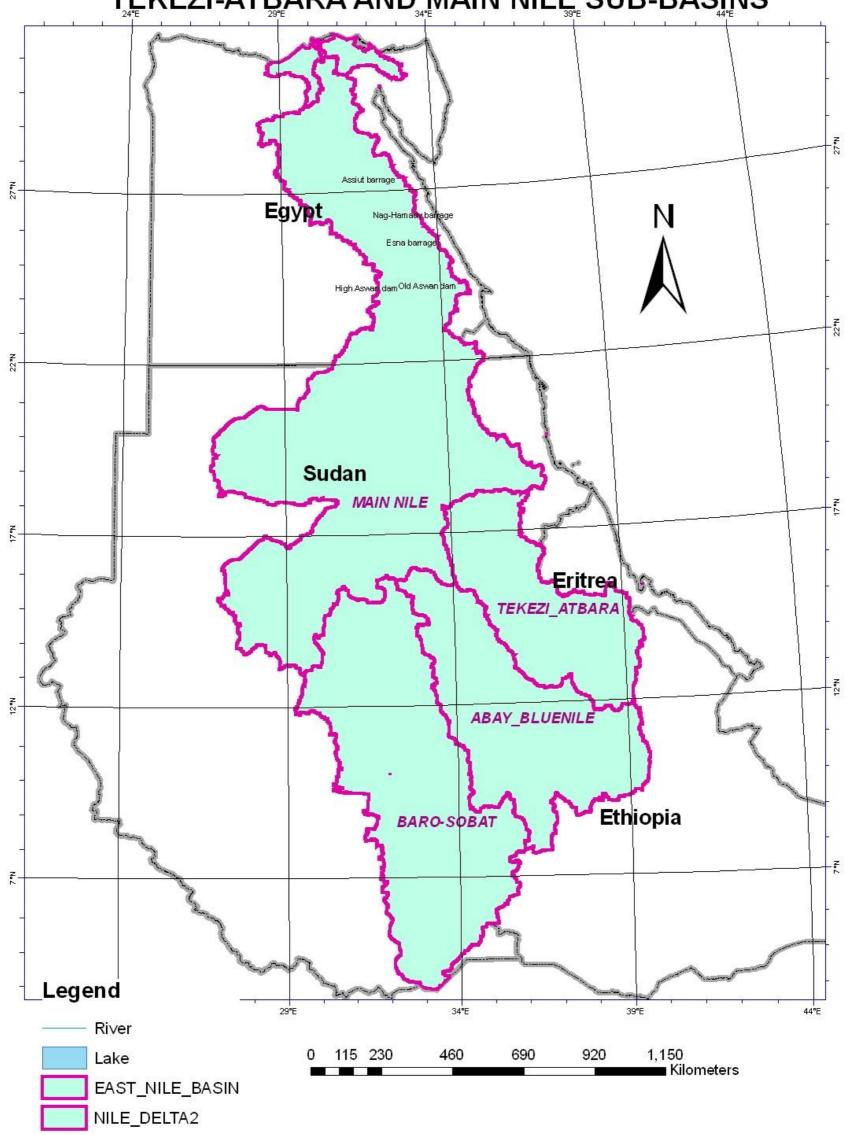
A. EGYPT AND EASTERN NILE BASIN.

- 1. EGYPT: EASTERN NILE BASIN AND SUB-BASINS.
- EGYPT: RELIEF AND DRAINAGE. Source: Radar shuttle mission digital terrain model.
- 3. EGYPT: ADMINISTRATION.
- 4. POVERTY INCIDENCE BY GOVERNORATE

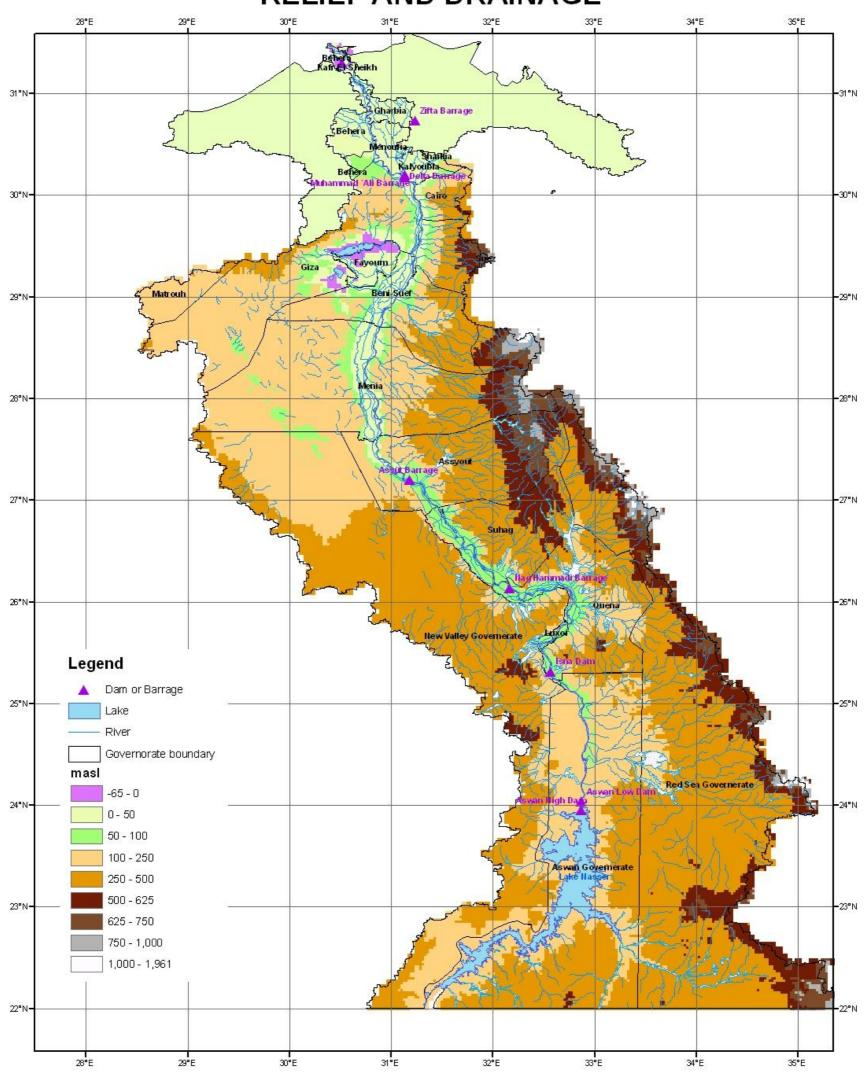
B. EGYPT – LAKE NASSER BASIN

- 5. LAKE NASSER BASIN: RELIEF AND DRAINAGE. (Source Shuttle Radar Mission DTM).
- 6. LAKE NASSER BASIN: GEOLOGY (Source: FAO, 1998 "Soil and Terrain Database for Northeast Africa).
- 7. LAKE NASSER BASIN: MAIN SOIL TYPES (FAO CLASSIFICATION. (Source FAO, 1998 "Soil and Terrain Database for Northeast Africa).
- 8. LAKE NASSER BASIN: DOMINANT LAND COVER TYPES (Source: Africover).
- 9. LAKE NASSER BASIN: ADMINISTRATION (STATES).
- 10. LAKE NASSER BASIN: POPULATION DENSITIES (Source: Oak Ridge national Laboratory, 1002. Landscan 2002 Global Population Database).
- 11. LAKE NASSER BASIN: EXISTING AGRICULTURAL DEVELOPMENT AREAS.
- 12. LAKE NASSER BASIN: POTENTIAL AGRICULTURAL DEVELOPMENT AREAS.
- 13. LAKE NASSER BASIN: THE TUSHKA SPILLWAY AND LAND RECLAMATION PROJECT

EASTERN NILE BASIN LOCATION OF THE BARO-SOBAT, ABAY-BLUE NILE, TEKEZI-ATBARA AND MAIN NILE SUB-BASINS

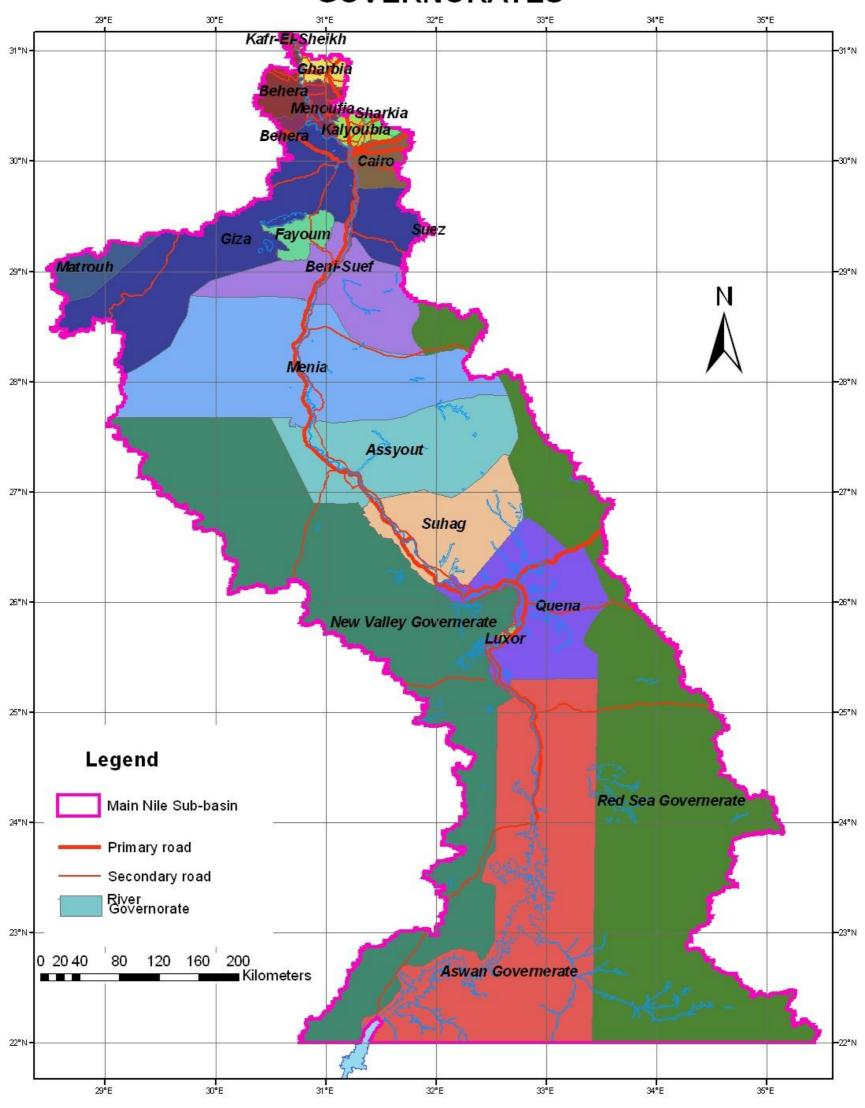


EGYPT MAIN NILE BASIN RELIEF AND DRAINAGE



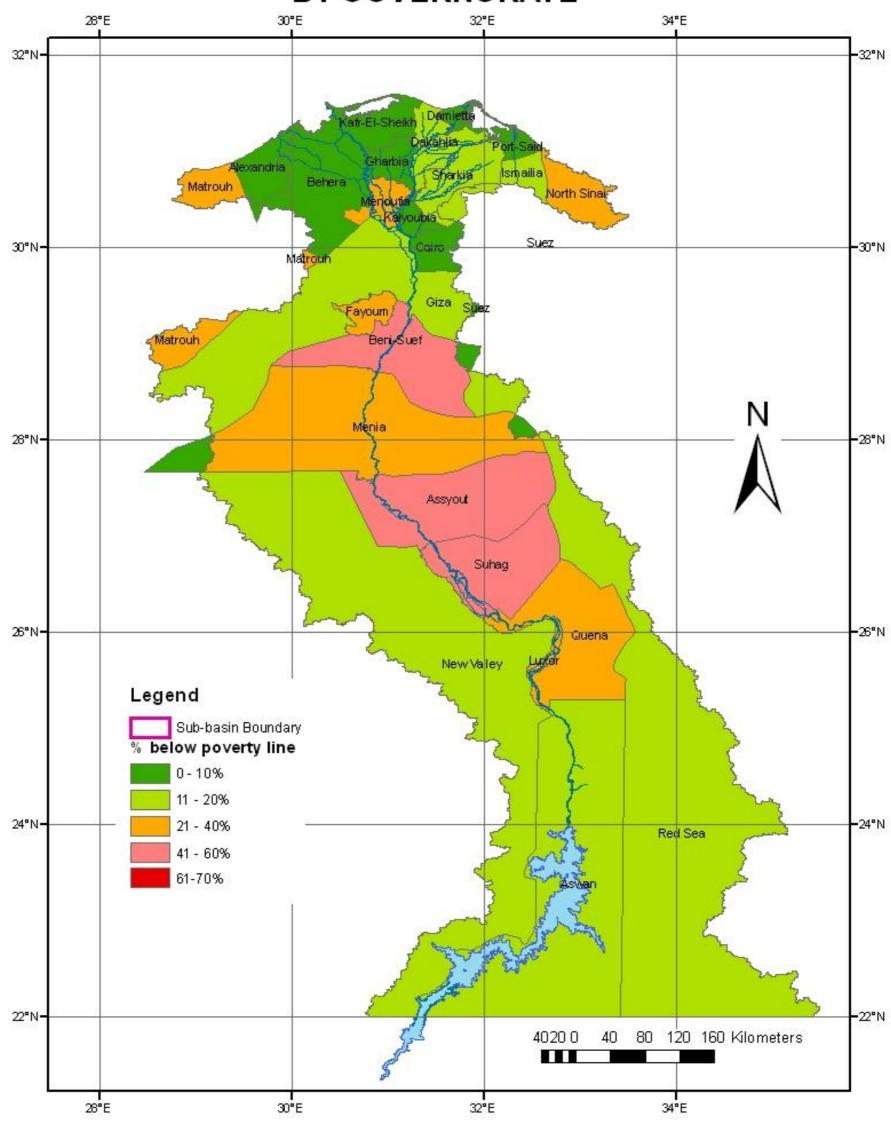
MAP 2. EGYPT: RELIEF AND DRAINAGE. Source: Radar shuttle mission digital terrain model.

EGYPT ADMINISTRATION UNITS GOVERNORATES



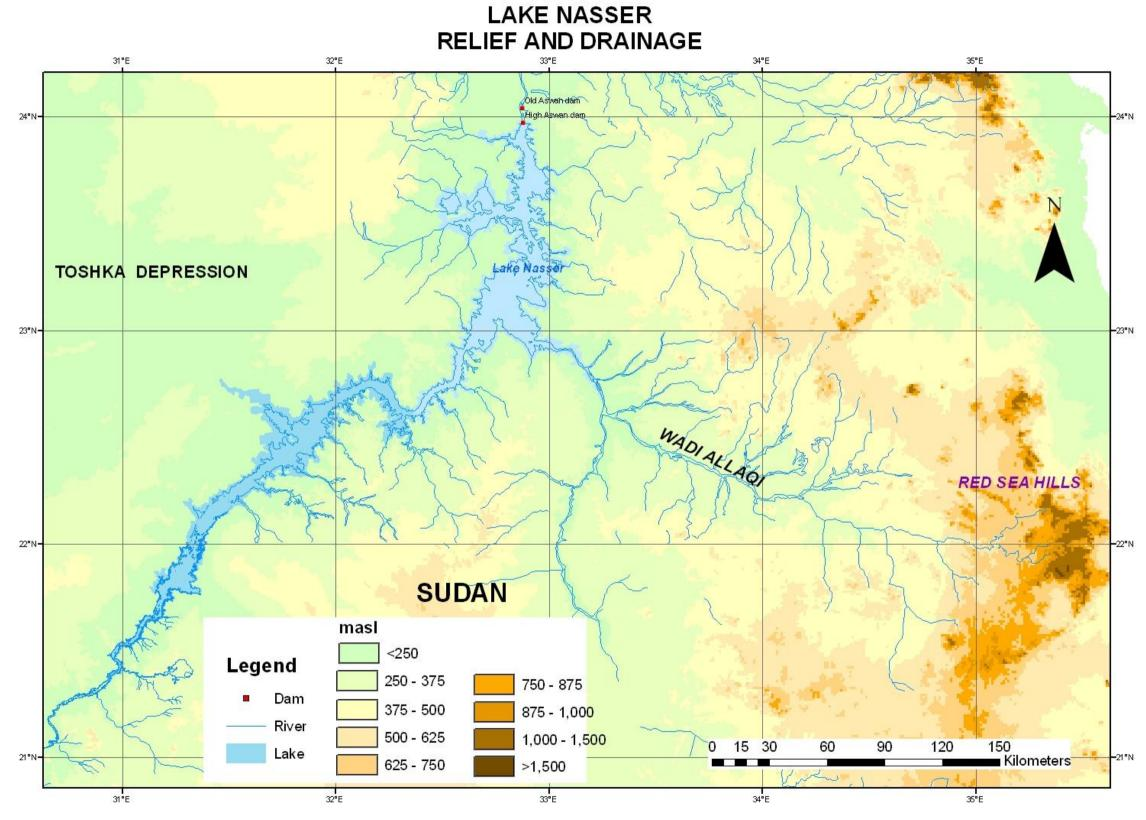
MAP 3. EGYPT: ADMINISTRATION.

EGYPT INCIDENCE OF POVERTY BY GOVERNORATE



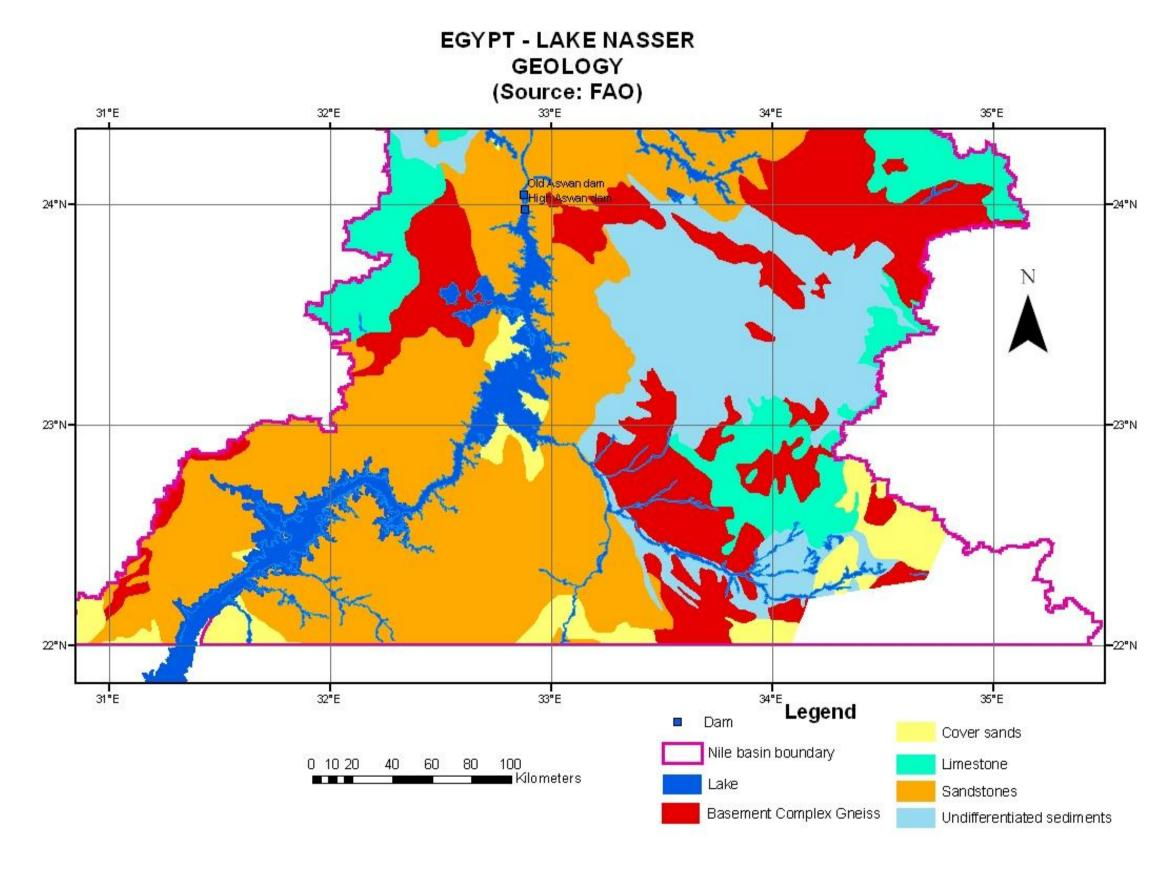
MAP 4. EGYPT: POVERTY INCIDENCE BY GOVERNORATE

B. EGYPT – LAKE NASSER BASIN



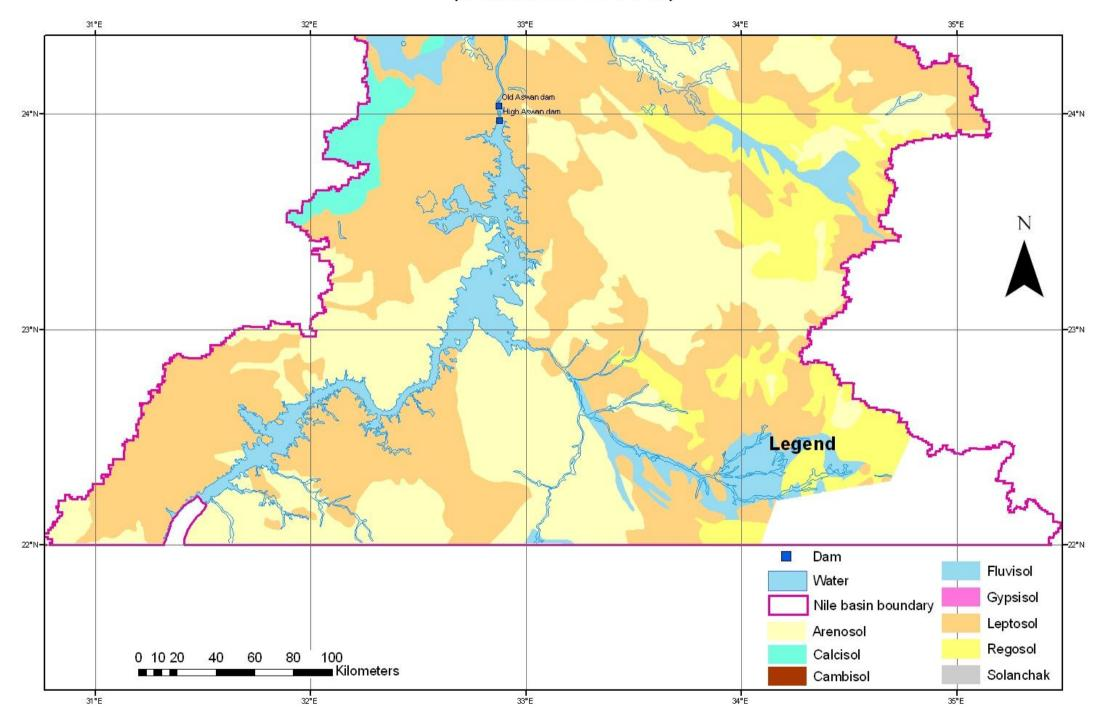
EGYPT

MAP 5. LAKE NASSER BASIN: RELIEF AND DRAINAGE. (Source Shuttle Radar Mission DTM).

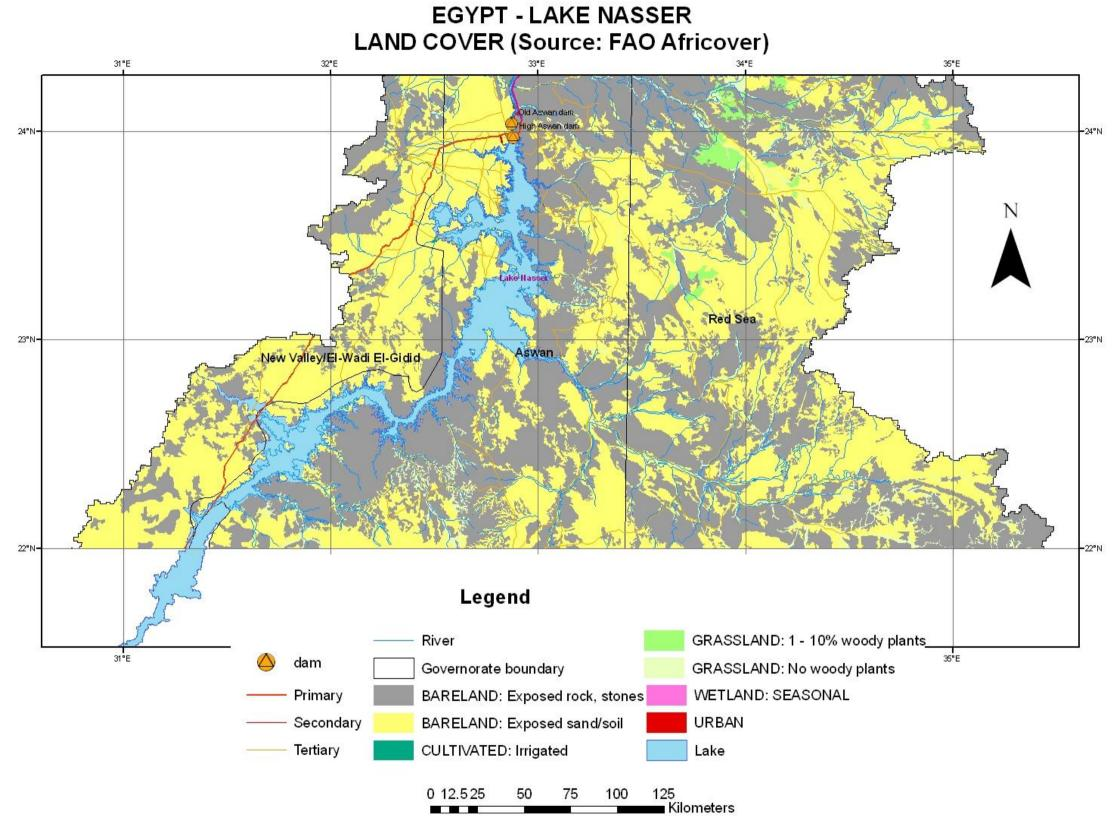


MAP 6. LAKE NASSER BASIN: GEOLOGY (Source: FAO, 1998 "Soil and Terrain Database for Northeast Africa).

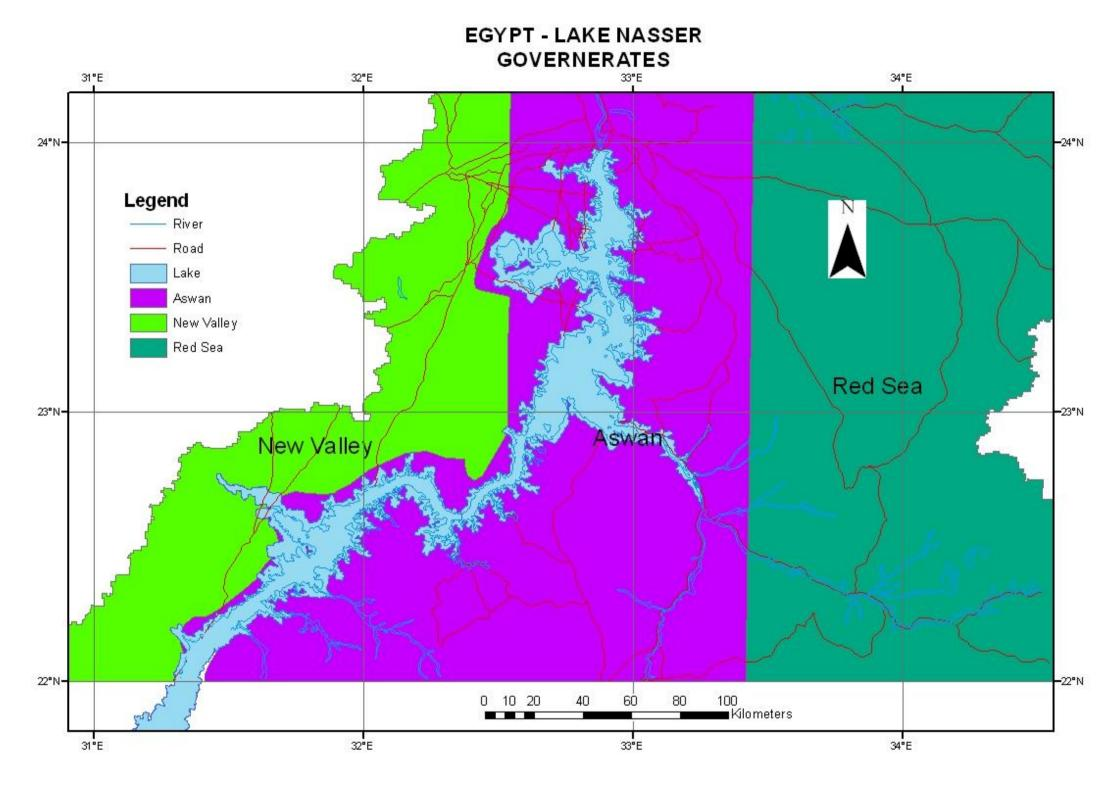
EGYPT - LAKE NASSER DOMINANT SOILS (FAO CLASSIFICATION) (Source: IGADD/FAO)



MAP 7. LAKE NASSER BASIN: MAIN SOIL TYPES (FAO CLASSIFICATION. (Source FAO, 1998 "Soil and Terrain Database for Northeast Africa).



MAP 8. LAKE NASSER BASIN: DOMINANT LAND COVER TYPES (Source: Africover).

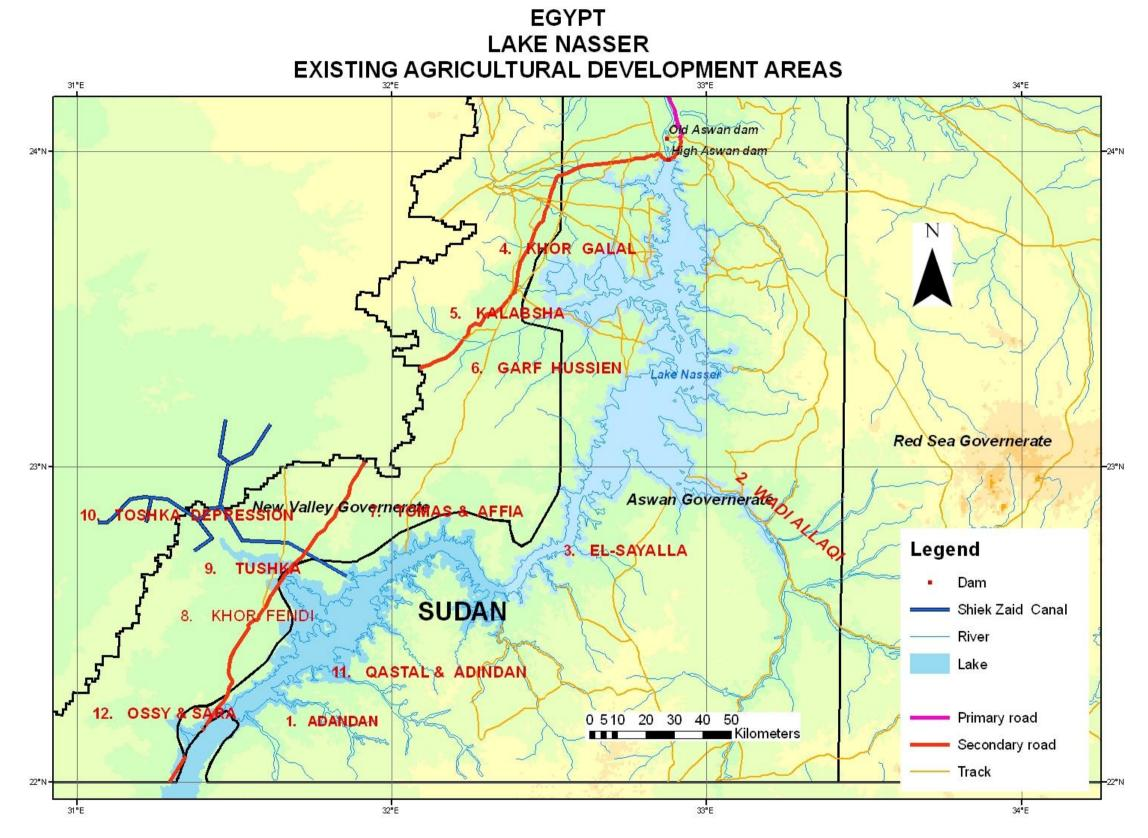


MAP 9. LAKE NASSER BASIN: ADMINISTRATION (GOVERNORATES).

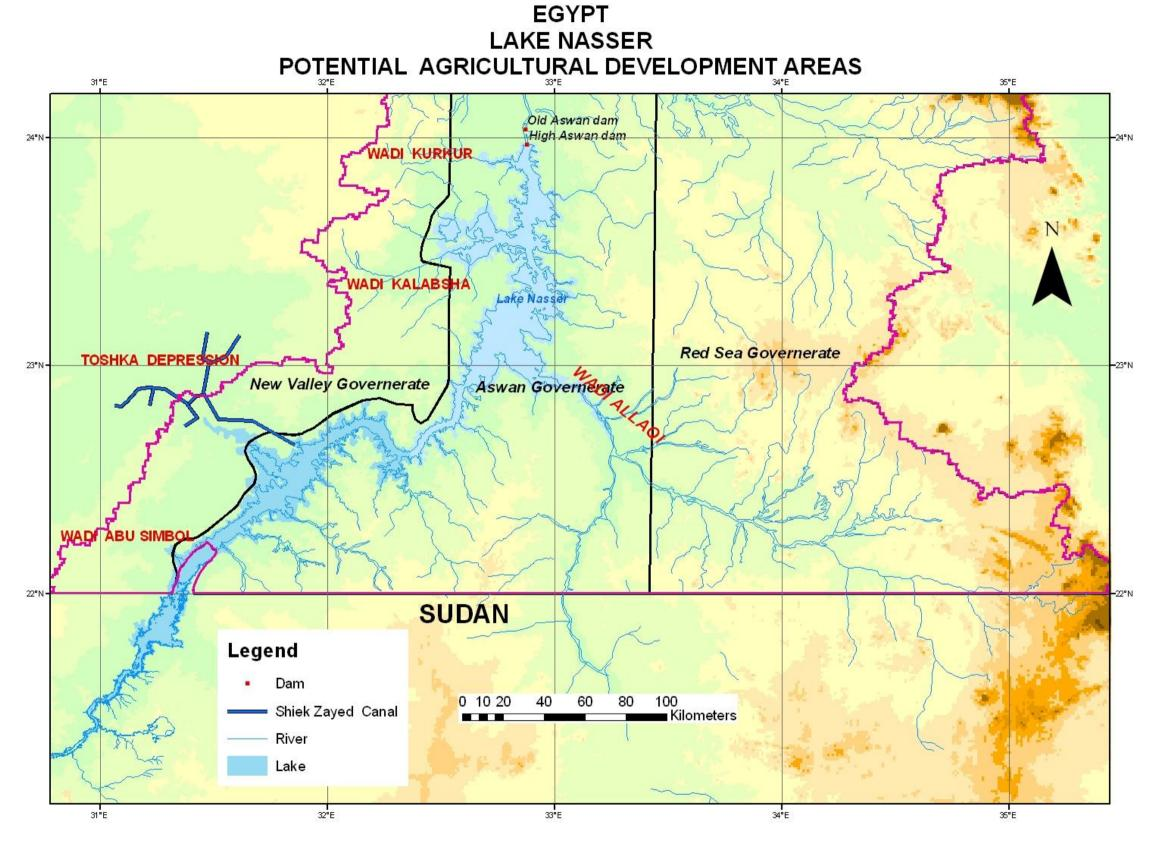
POPULATION DENSITY Legend Lake Administrative boundaries River Nile basin boundary Population density Value 0 - 25ppkm2 26-50ppkm2 51-100ppkm2 101-200ppkm2 201-300ppkm2 100 150 200

EGYPT - LAKE NASSER

MAP 10. LAKE NASSER BASIN: POPULATION DENSITIES (Source: Oak Ridge national Laboratory, 1002. Landscan 2002 Global Population Database).

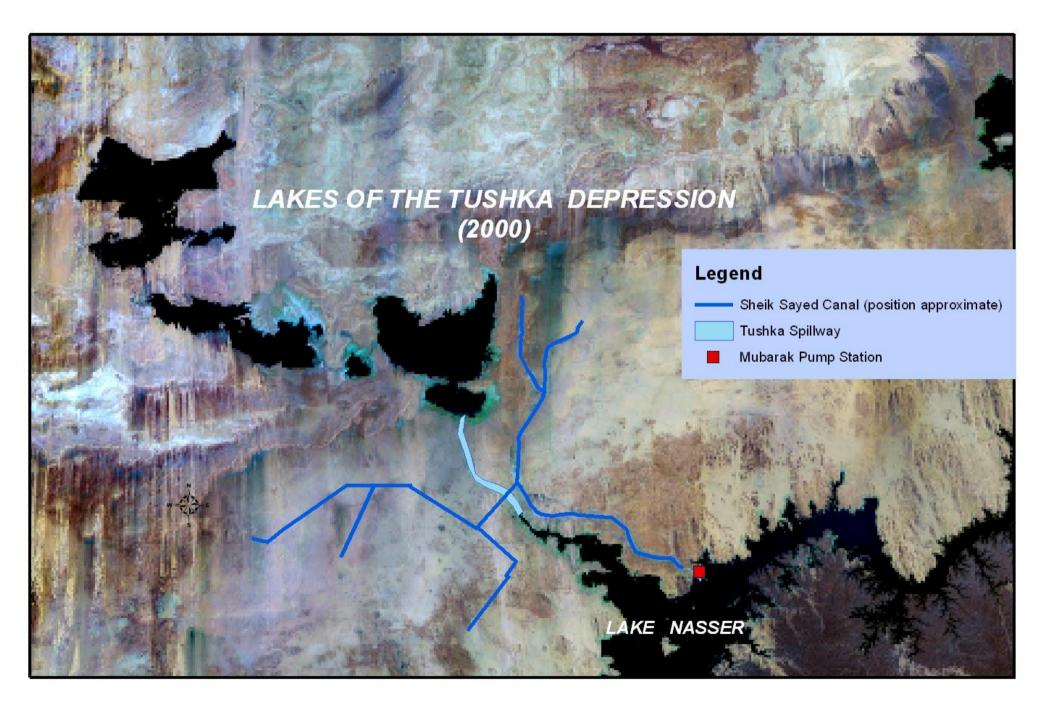


MAP 11. LAKE NASSER BASIN: EXISTING AGRICULTURAL DEVELOPMENT AREAS.



MAP 12. LAKE NASSER BASIN: POTENTIAL AGRICULTURAL DEVELOPMENT AREAS.

EGYPT
LAKE NASSER
THE TUSHKA SPILLWAY AND LAND RECLAIMATION PROJECT



MAP 13. LAKE NASSER BASIN: THE TUSHKA SPILLWAY AND LAND RECLAMATION PROJECT